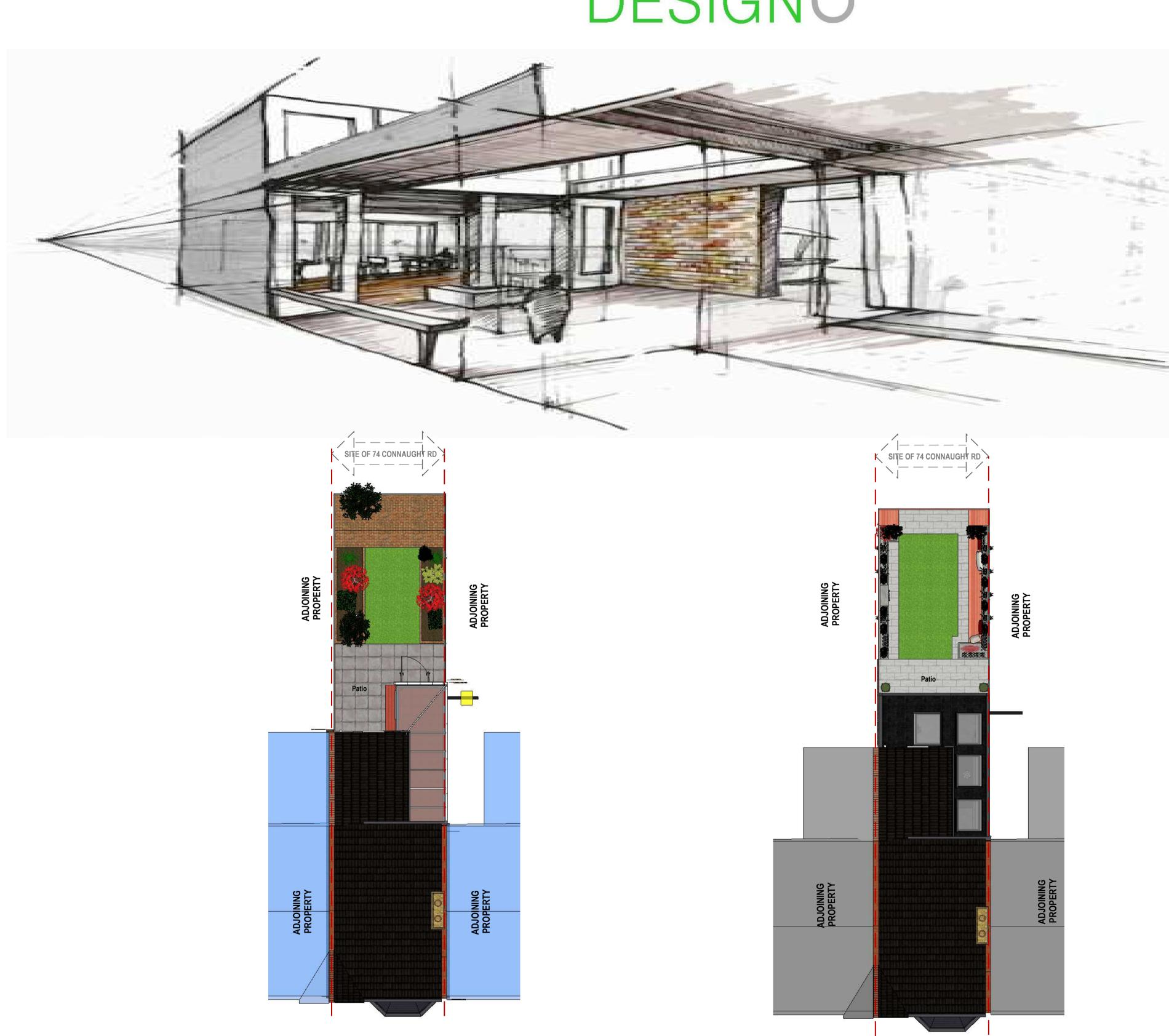


## GREAT WEST S DESIGNS



-The general contractor is responsible for the verification of all dimensions on site and shall inform the contract surveyor of any discrepancies.

-Do not scale from this drawing. Use figure dimension only.

-Existing foundations, lintels and wall to be exposed if required by building control for assessment and upgrading if found inadequate.

-Drawings copyright of Great West Design Ltd. Drawings to be used for stated purpose only.

-Note all drawings to be read in conjunction with engineers drawings.

-If there are any queries contractor to contact surveyor mediately.

-All stair dimensions are to be confirmed by installer prior to instalation and any discrepancies to be brought to the attension of the surveyor.

-This drawing is for negotiations with the Local Authority Planning & Building Control departments.

-In the event that it is used for construction then the builder is responsible for checking on site all dimensions and relevant information prior to the commencement of works to ensure the accuracy of any information contains.

The deciries when the drawing-Any discrepancy must be notified before work construction. The advance of the surveyor.

The deciries are the surveyor mediately of the surveyor that the surveyor.

The deciries are the surveyor mediately of the surveyor that the surveyor and the surveyor are surveyor.

-The drawing may only be used for the address shown and may not be copied without permission. These drawing are Copyright controlled.
-The final position of all walls and projections in relation to boundary must be agreed between building owners prior to any works carried out on site.

-All boundaries shown on the drawings are for illustration purposes only.

- All developments must comply with planning permissions and planning conditions approved by local authority

NOTE: ALL FINAL LAYOUTS ARE TO BE AGREED BETWEEN THE CLIENT AND THE CONTRACTOR PRIOR TO WORKS STARTING ON SITE. THE POSITION, TYPE, MAKE AND STYLE OF MATERIALS ARE FOR ILLUSTRATION PURPOSES ONLY

**NOTE:** THIS DRAWING TO BE READ IN CONJUNCTION WITH **ENGINEERS CALCULATIONS AND** SPECIFICATION

**DRAWINGS TO BE** APPROVED BY BUILDING CONTROL **DEPARTMENT PRIORTO WORKS** COMMENCING ON SITE





**REAR** 

**REAR** 

## DESIGN TEAM PROJECT DATA

**BUILDING AREA:** 

OWNER:

NAME: Chris Frisk ADDRESS: 74 Connaught Road Teddington

TW11 0PX

SITE COVERAGE: **ARCHITECT:** 

NAME: Great West Design ADDRESS: 30 Heath Road, Twickenham, Tw1 4bz PARCEL AREA:

TOTAL IMPERVIOUS COVERAGE: TOTAL ALLOWABLE IMPERVIOUS COVERAGE:

LAND SURVEYOR: **CONSTRUCTION SUMMARY: ADDRESS** 

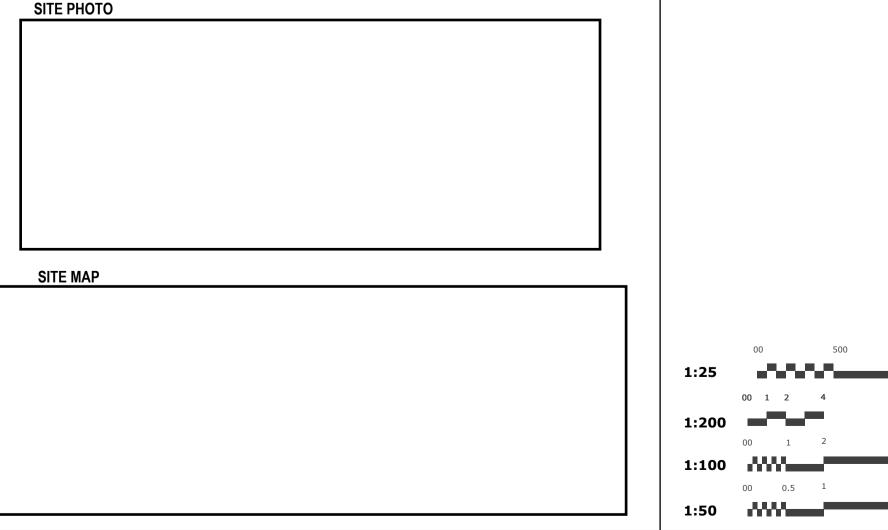
CONSTRUCTION TYPE:

STRUCTURAL ENGINEER: NAME: Great West Design ADDRESS: 30 Heath Road, Twickenham, Tw1 4bz

**ENGINEER:** ADDRESS

**GEOTECHNICAL ENGINEER:** 

ADDRESS

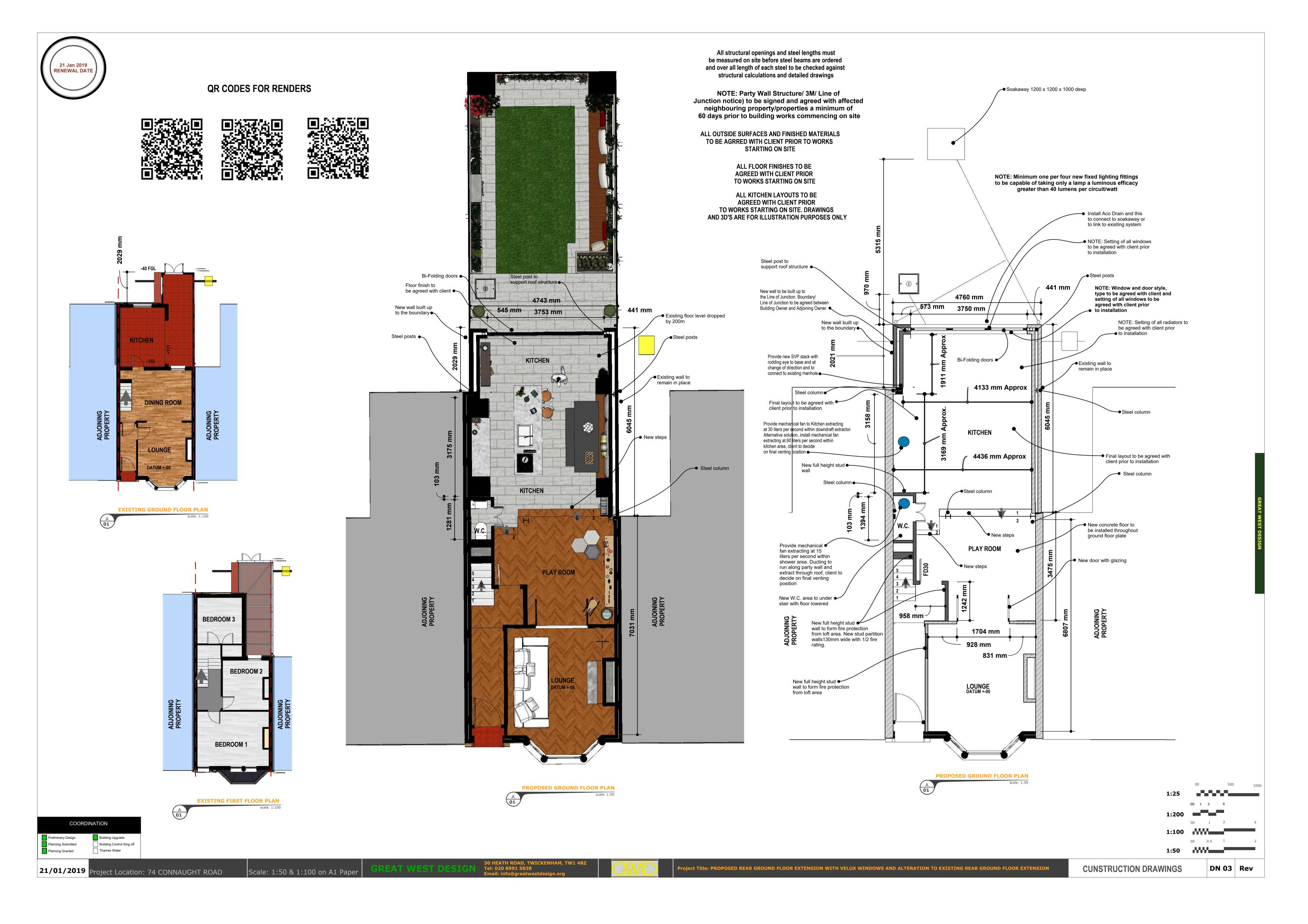


Building Upgrade Building Control Sing off Thames Water Planning Granted

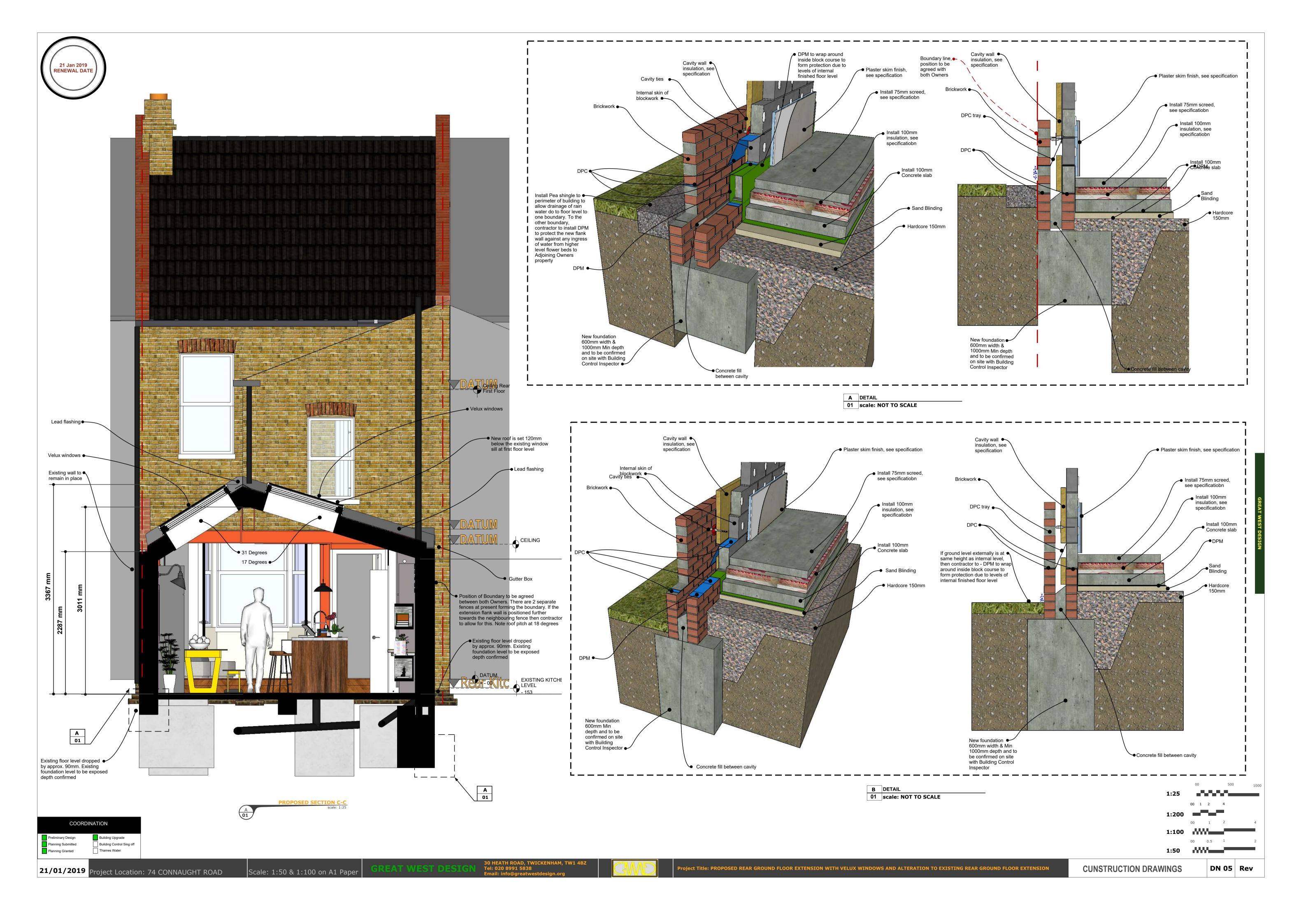
COORDINATION

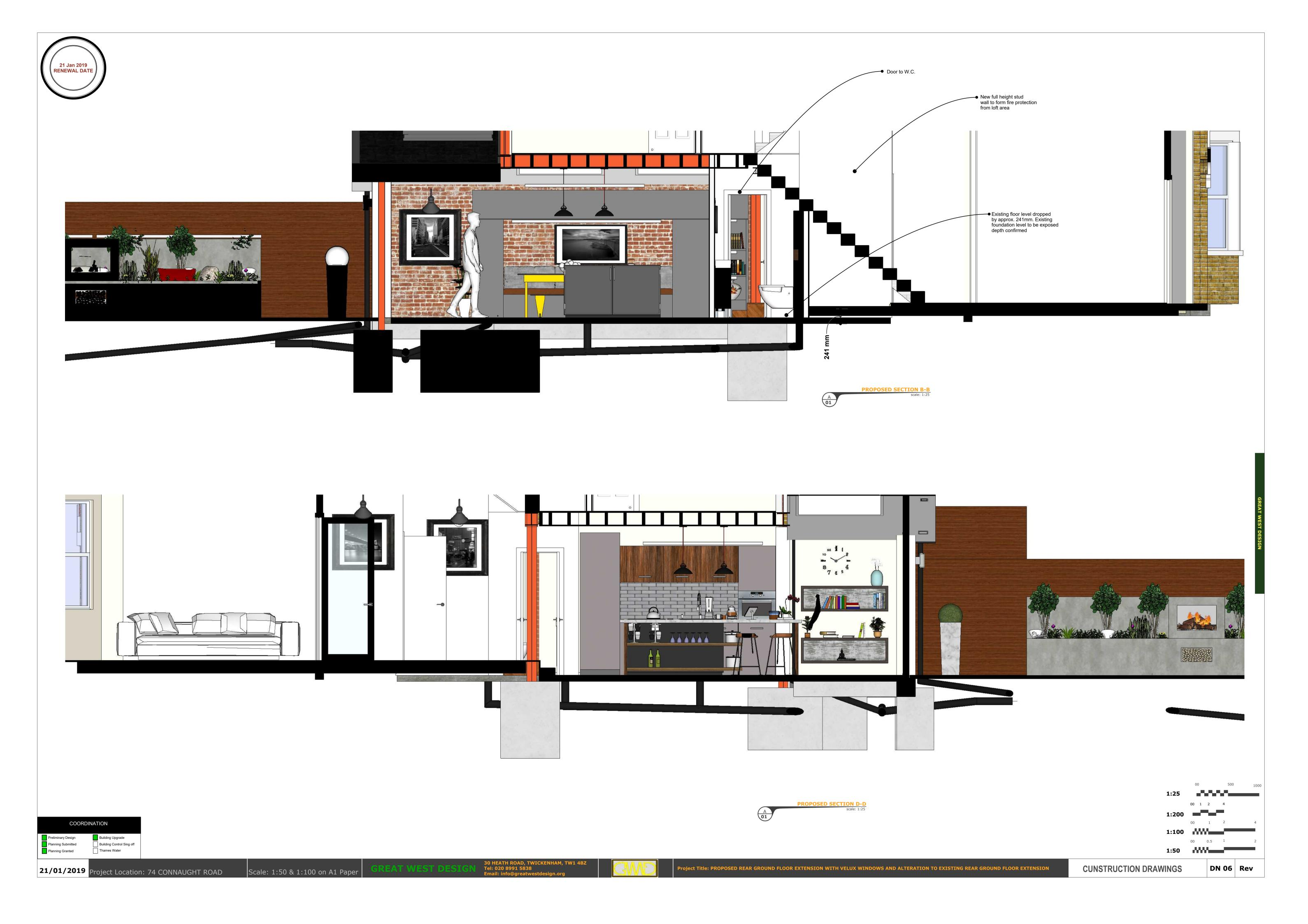
PROPOSED SITE PLAN

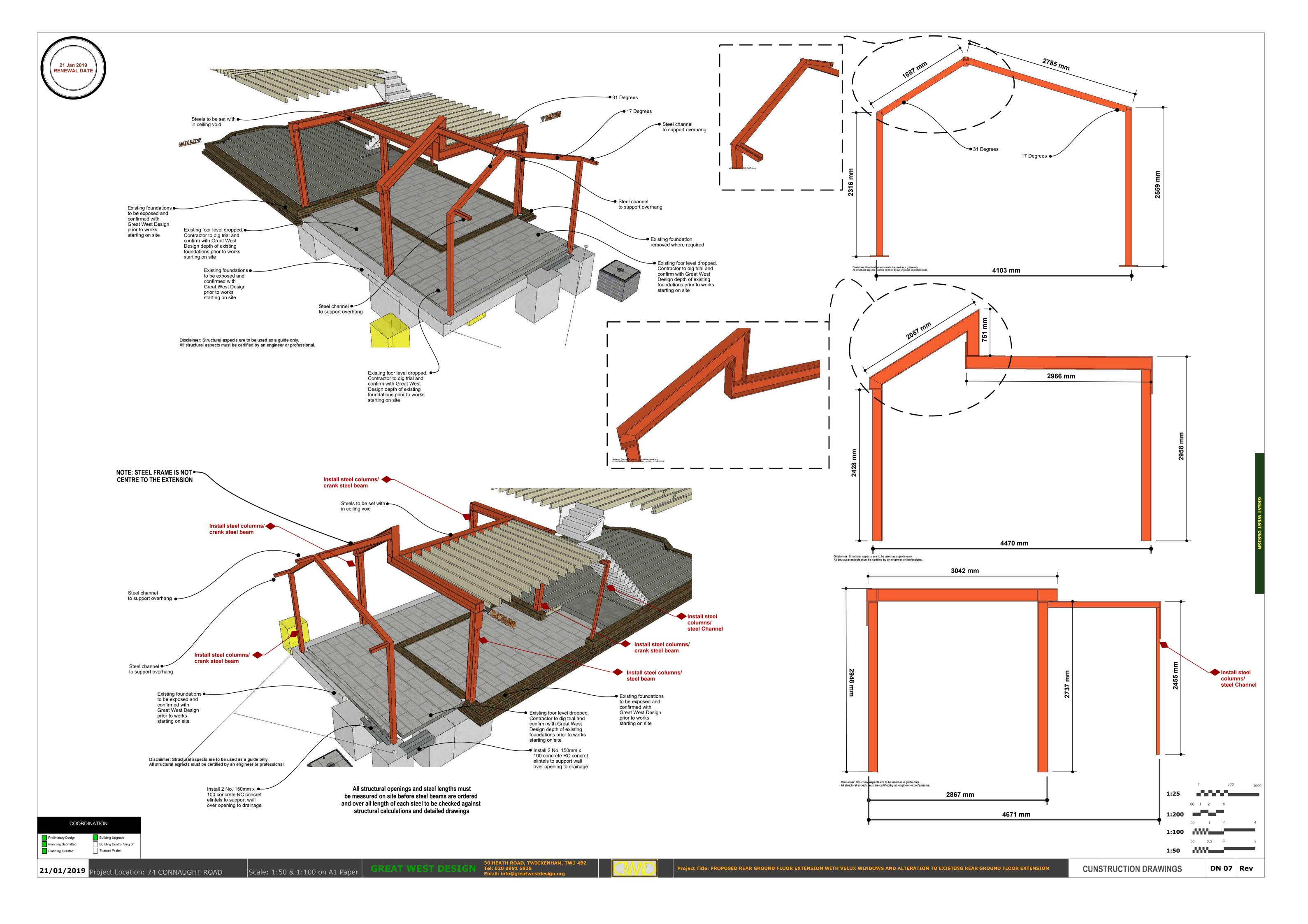
**EXISTING SITE PLAN** 

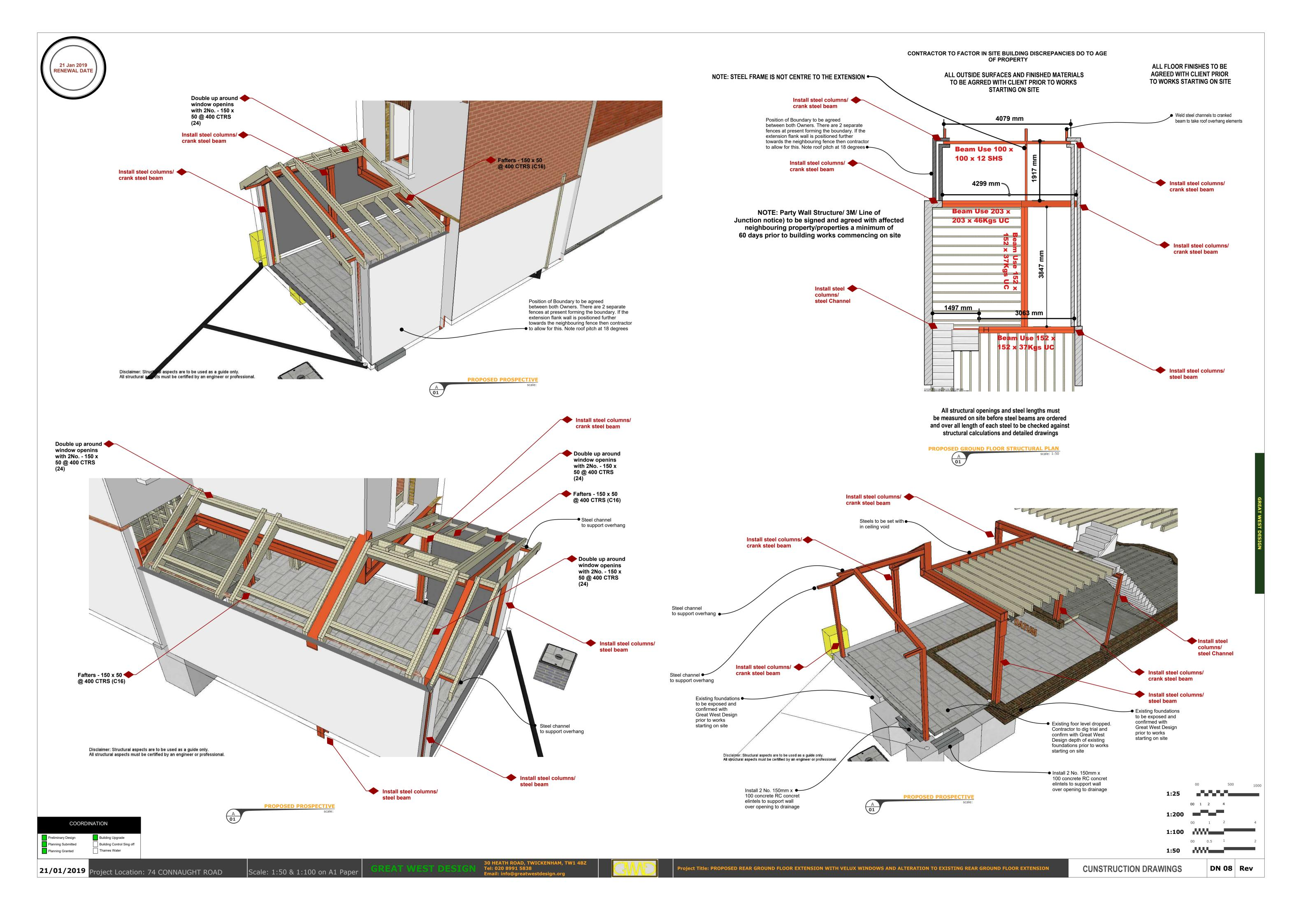


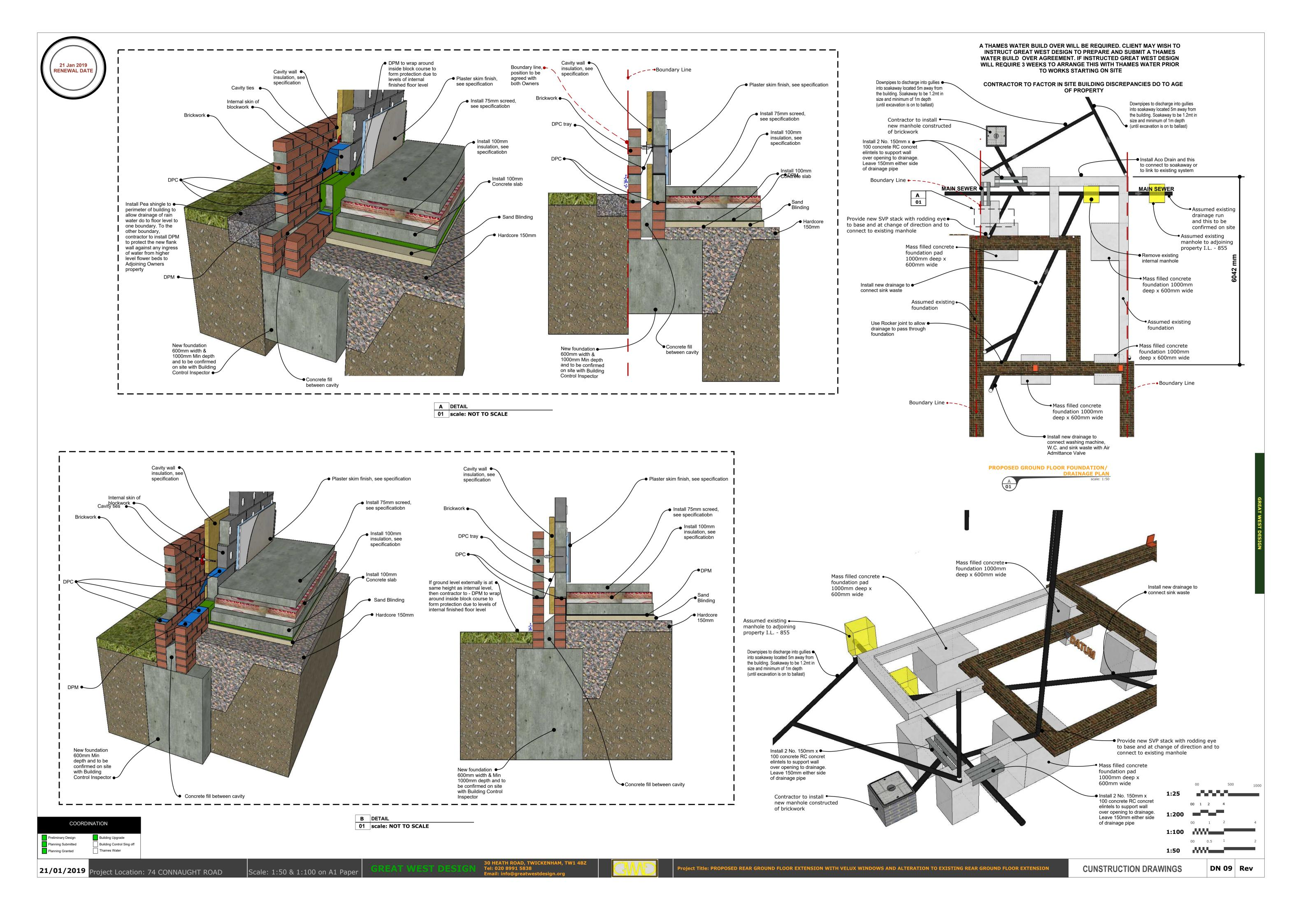




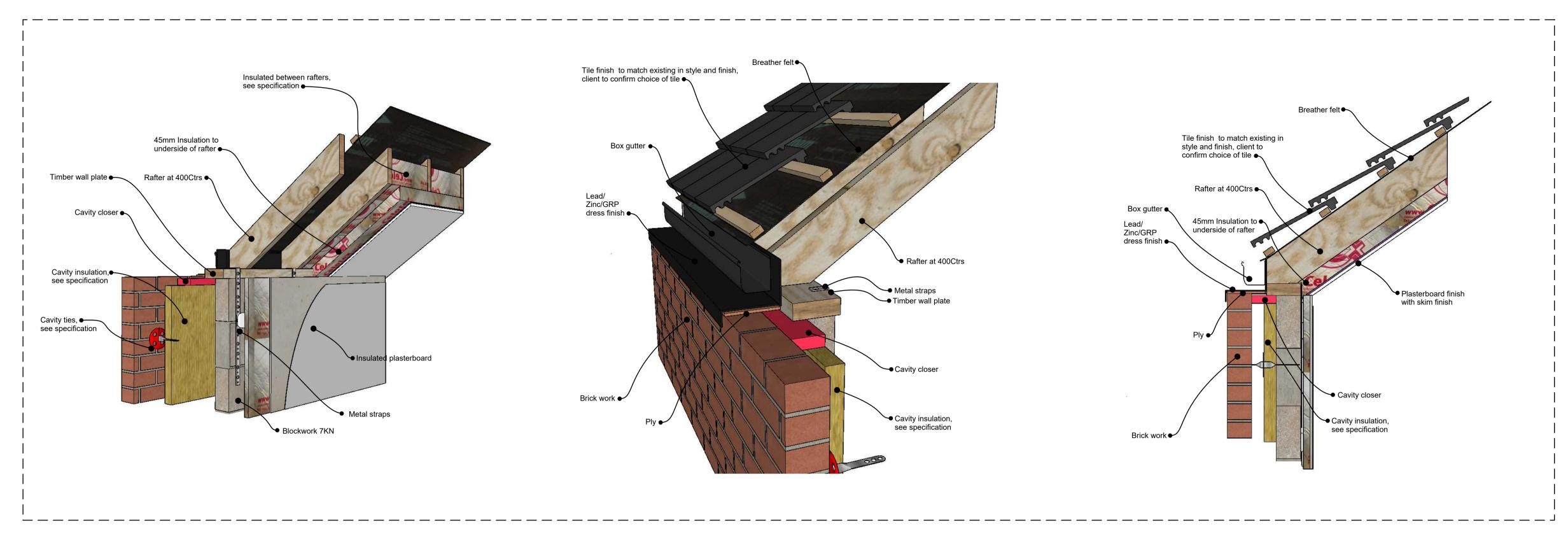






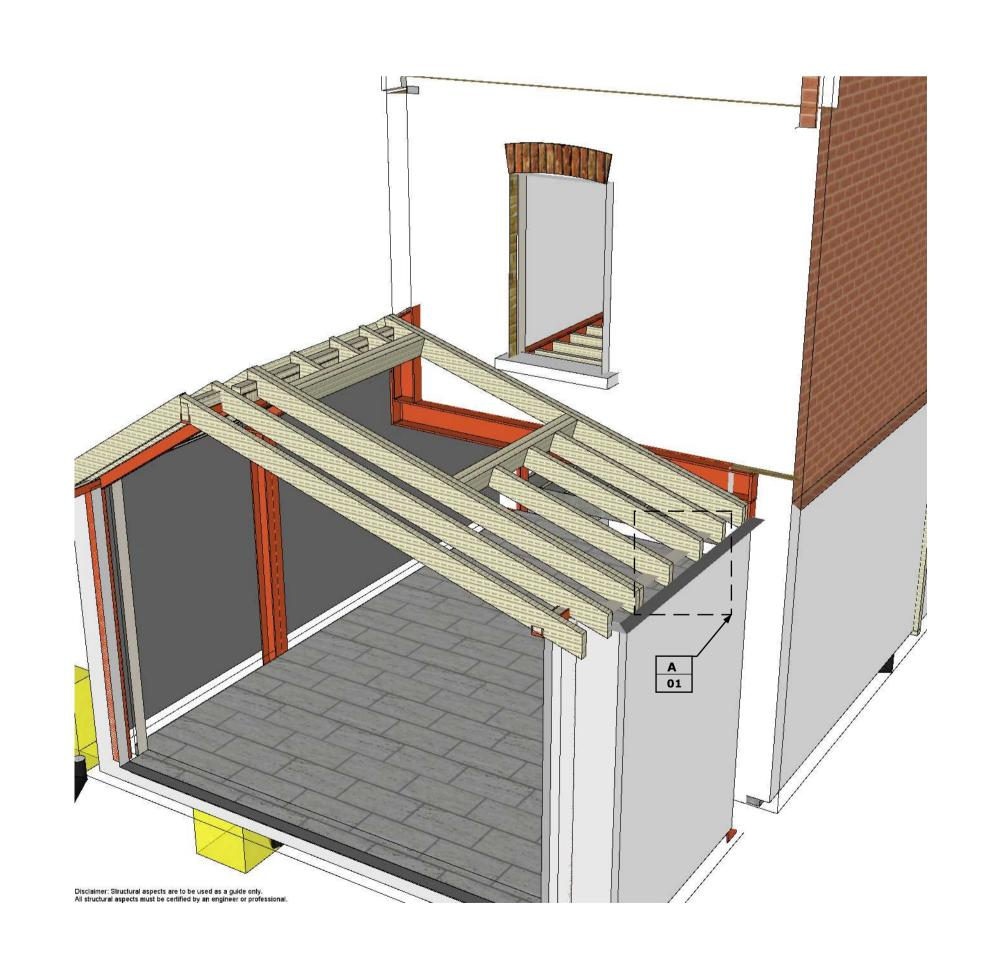






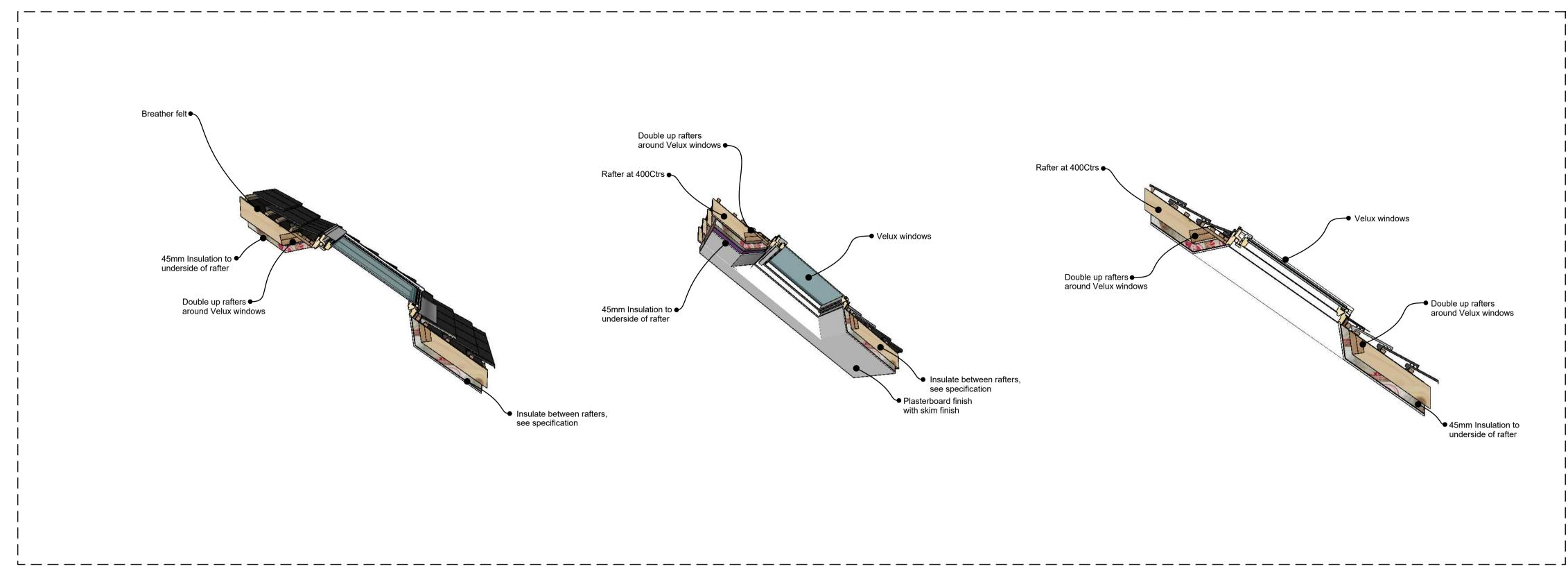




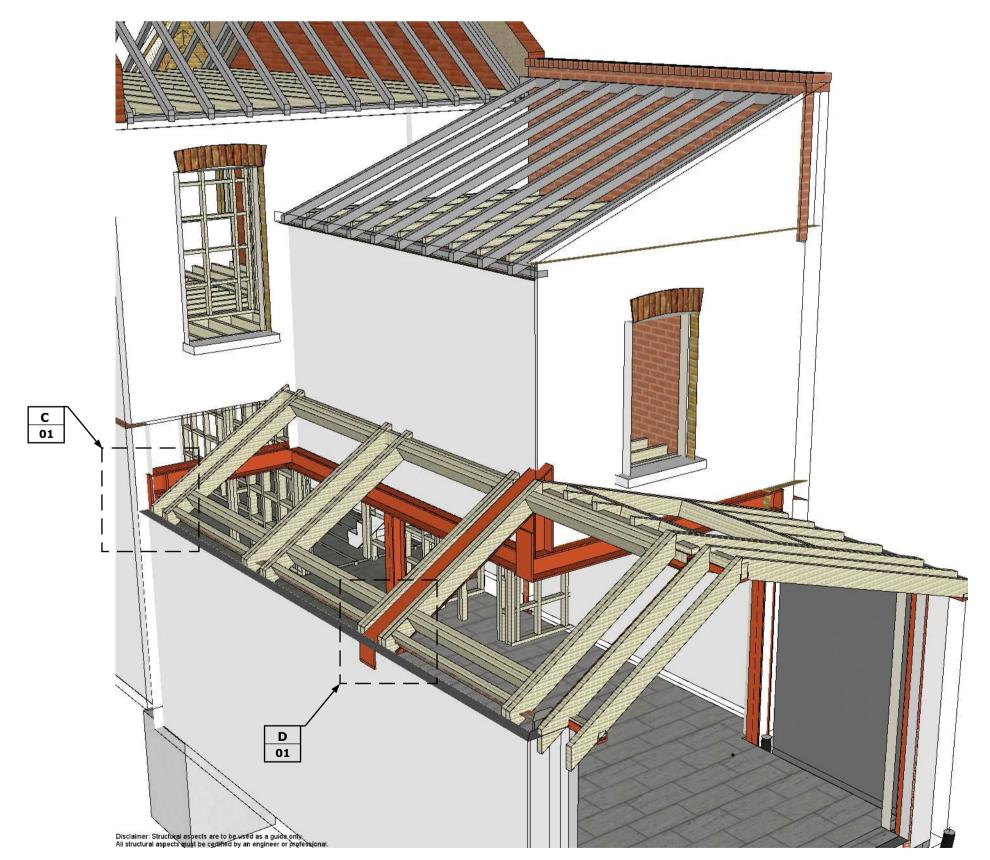


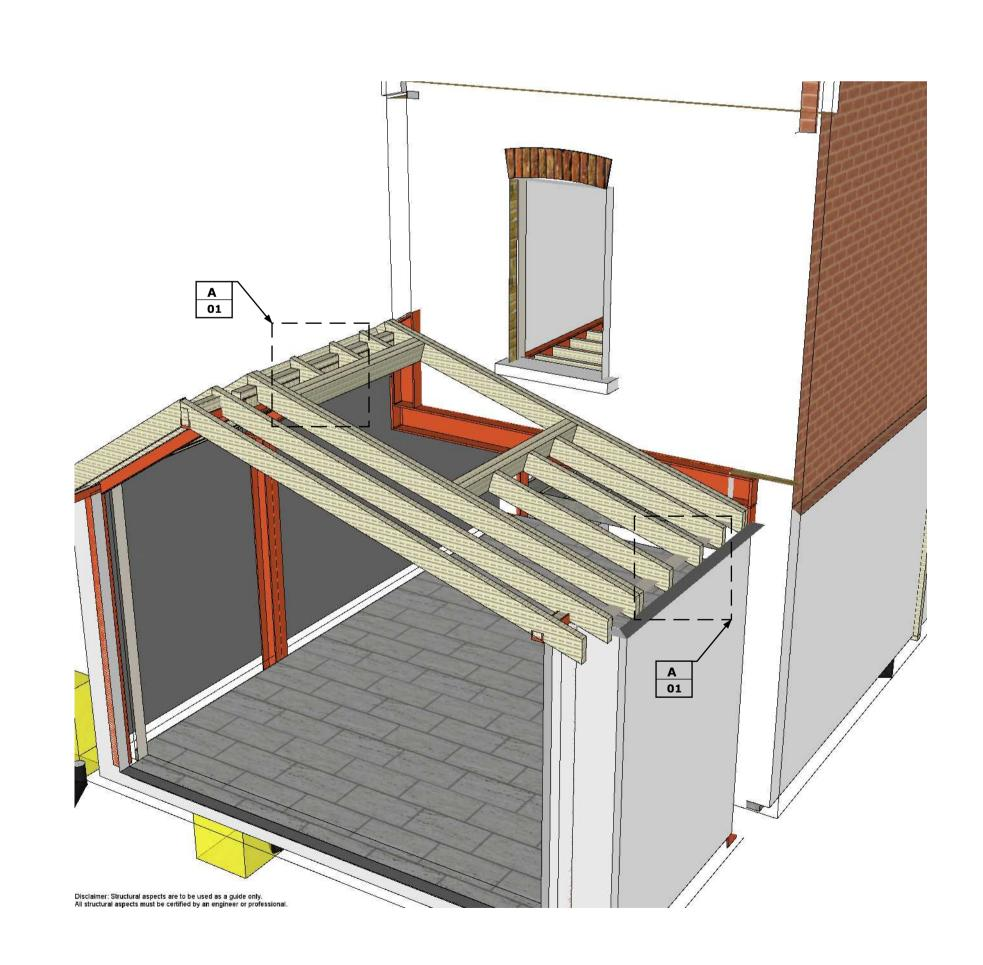
COORDINATION











COORDINATION

DN 11 Rev

















PROPOSED PROSPECTIVE

A

scale:

COORDINATION

Preliminary Design
Planning Submitted
Planning Granted

Building Upgrade
Building Control Sing off
Thames Water

ICKENHAM, TW1 4BZ



1:25

00 1 2 4

1:200

00 1 2 4

1:100

00 0.5 1 2

1:50

**CUNSTRUCTION DRAWINGS** 

DN 12 Rev

